AGENDA REGULAR DRAINAGE MEETING JULY 11, 2018 8:30 A.M.

- 1. Open Meeting
- 2. Approve Agenda
- 3. Approve Minutes

DD 8 & DD 122 June 27, 2018 Public Hearing on Completion of Contract June 27, 2018 Regular Drainage Meeting

Documents:

6_27_2018 - DRAINAGE MINUTES.PDF DD 8 AND 122 COMPLETION HRG 6_27_2018 - MINUTES.PDF

- 4. DD 22 Approve Plans And Specifications
- 5. DD 72 Acknowledge Receipt Of Completion Report And Set Completion Hearing Date

Documents:

6833 - DD 72 COMPLETION REPORT.PDF

6. DD 52 - Approve Work Order Request #215

Documents:

DD 52 WO 215 REQUEST.PDF DD 52 WO 215 MAP.PDF

7. DD 143 - Discuss, With Possible Action, Golf Course Seeding

Documents:

DD 143 SEEDING.PDF

8. DD 25 - Discuss, With Possible Action, Repair Summary For Work Order #209

Documents:

DD25WO209.PDF

9. DD 34 - Discuss, With Possible Action, Repair Summary For Work Order #206

Documents:

DD34WO206.PDF

10. DD 55-3 Lat 12 - Discuss, With Possible Action, Repair Summary For Work Order #201

Documents:

DD55-3WO201.PDF

11. DD 119 - Discuss, With Possible Action, Repair Summary For Work Order #210 Documents:

DD119WO210.7-9-18.PDF

12. DD 167 - Discuss, With Possible Action, Repair Summary For Work Order #208 Documents:

DD167WO208.PDF

- 13. Other Business
- 14. Adjourn Meeting

REGULAR DRAINAGE MEETING

6/27/2018 - Minutes

1. Open Meeting

Hardin County Board of Supervisors Chairman, BJ Hoffman, opened the meeting. Also present were Supervisors, Lance Granzow and Renee McClellan; Landowner, Jim Cleveland; Contractor, Matt DeSchamp with M & D Construction; Lee Gallentine with Clapsaddle-Garber Associates (CGA); Drainage Clerk, Tina Schlemme.

2. Approve Agenda

Granzow moved, Hoffman seconded to approve the agenda as presented. All ayes. Motion carried.

3. Approve Minutes

Granzow moved, Hoffman seconded to approve the minutes of the June 13, 2018 regular drainage meeting. All ayes. Motion carried.

4. Approve Claims For Payment

Granzow moved, Hoffman seconded to approve the claims for payment with pay date of Friday, June 29, 2018. All ayes. Motion carried.

DD 22 ENG SVCS 5/9-6/15	Clansaddla Carbor Assoc	¢.	1 111 00
	Clapsaddle-Garber Assoc	-	1,111.80
DD 1 WO 91 WATERWAY INVESTIGATION 10/1/17-6/15/18	Clapsaddle-Garber Assoc	\$	640.55
DD 1 RECLASS COMMISSION	Walters, Chuck	\$	205.20
DD 1 RECLASS COMMISSION	Prochaska, Dennis	\$	205.20
DD 8 COMPLETION HRG NOTICE 6-27-2018	Mid-America Publishing Corp	\$	17.25
DD 25 WO 48 REVISIONS TO UPRR TILE CROSSING 4/6-6/	Clapsaddle-Garber Assoc	\$	582.00
DD 34 ANNEXATION COMMISSION	Walters, Chuck	\$	111.00
DD 34 ANNEXATION COMMISSION	Prochaska, Dennis	\$	111.00
DD 41 WO 194 ENG SVCS 10/1/17-6/1/18	Clapsaddle-Garber Assoc	\$	1,786.10
DD 72 ENG SVCS & RECLASS OVERCHG CREDIT 5/9-6/1	Clapsaddle-Garber Assoc	\$	522.40
DD 72 RECLASS COMMISSION	Prochaska, Dennis	\$	273.60
DD 72 RECLASS COMMISSION	Walters, Chuck	\$	273.60
DD 72 WO 71 PAY EST 5	M D Construction, inc	\$1	14,910.03
DD 122 COMPLETION HRG NOTICE 6-27-2018	Mid-America Publishing Corp	\$	17.26
DD 143 RECLASS COMMISSION	Prochaska, Dennis	\$	269.40
DD 143 RECLASS COMMISSION	Walters, Chuck	\$	269.40
DD 55-3 LAT 9 RECLASS COMMISSION	Walters, Chuck	\$	109.80
DD 55-3 LAT 9 RECLASS COMMISSION	Prochaska, Dennis	\$	109.80
DD 55-3 LAT 9A RECLASS COMMISSION	Walters, Chuck	\$	109.80
DD 55-3 LAT 9A RECLASS COMMISSION	Prochaska, Dennis	\$	109.80
DD 55-3 LAT 9C RECLASS COMMISSION	Prochaska, Dennis	\$	109.80
DD 55-3 LAT 9C RECLASS COMMISSION	Walters, Chuck	\$	109.80

5. DD 95 - Discuss, With Possible Action, Landowner Concerns Re: Current Project

Cleveland explained that his neighbors receive most of the benefit for the tile through his family's land and feels it's unfair that his dad pays 42% of the cost. He stated the county used to just do spot repairs and doesn't understand why a longer length of tile is being replaced. Granzow explained that the tile is in poor condition and to repair a segment can sometimes being a longer length until they find good tile to connect to. Cleveland stated he has concerns regarding his dad's health as he's very upset with the drainage repairs happening. Gallentine presented photos of a new blowout on the lateral that the contractor noticed while out doing the current repair. This location is approximately 20 feet west of the previous repair. There was another sinkhole found on the main near the lateral 3 connection. Cleveland asked that they leave the hole on the main for now as the water is flowing. He will mark the location with a flag and farm around it. The Trustees agreed they would leave the hole as long as water is flowing. Granzow moved, McClellan seconded to repair the new lateral blowout from the previous repair. If the repair needs to go further than the 20 feet, then CGA is to get back to the Trustees. It was discussed that if it does need to go further, they may open up the tile and obtain a legal agreement from Cleveland. All ayes. Motion carried.

6. DD 72 - Discuss, With Possible Action, Contractor Updates

DeSchamp stated the project is pretty much complete. All punchlist items have been completed and he is ready to receive his final payment as has has bills that need paid. Schlemme and Gallentine explained that a Completion Report needs submitted. Once acknowledged by the Trustees, than a completion hearing needs scheduled, which is typically about 20 days later. Once the completion of the project is approved then the Code of lowa states payment must not occur until 30 days or more after. DeSchamp stated he felt the engineer did not respond timely to his concerns and wants the project wrapped up as soon as possible. Gallentine stated he would have the completion report ready for the next meeting on July 11, 2018. Schlemme added that once the completion report is acknowledged at the July 11 meeting, that they could schedule an August 1 hearing. If no landowners raise concerns and the Trustees are able to accept the completion on that date, then the final payment could be made as soon as September 1, but the next payment process will not occur until September 14.

7. DD 22 - Approve Plans And Specifications And Set Bid Letting Date

Gallentine explained that Thomas was called away to another meeting so the plans and specifications were ready, but but not formally submitted. The Trustees stated they were okay with setting the date and approving the plans and specs at their next meeting. McClellan moved, Granzow seconded to set the bid letting for Wednesday, July 25, 2018 at 8:30 a.m. in the large conference room of the Hardin County Courthouse. All ayes. Motion carried.

8. DD 1 - Approve Correspondence With Landowner

McClellan moved, Granzow seconded to approve the correspondence with landowner, Michael Rickert. All ayes. Motion carried.

Discuss, With Possible Action, IDDA Invoice And Benefits
 The Trustees agreed not to become members of the IDDA at this time.

10. Other Business

DD 72 - Gallentine stated that with accusations made from the contractor, that he is open to have a conversation with any of the Trustees. He also explained that there had been concerns his reclassification expenses had exceeded the previously approved \$5,000. He stated he has reduced the most recent invoice for that overage so the district has been refunded. Schlemme added that this reduction is included in the payment made on the claims approved this meeting.

11. Adjourn Meeting

McClellan moved, Granzow seconded to adjourn the meeting. All ayes. Motion carried.

PUBLIC HEARING ON COMPLETION OF CONTRACT ON REPAIRS TO MAIN TILE DRAINAGE DISTRICT 122 AND LATERAL 2 TILE DRAINAGE DISTRICT 8, HARDIN COUNTY

6/27/2018 - Minutes

1. Open Meeting

Hardin County Board of Supervisors Chairman, BJ Hoffman, opened the meeting. Also present were Supervisors, Lance Granzow and Renee McClellan; Landowner, Marvin Kramer; Contractor, Matt DeSchamp with M & D Construction; Lee Gallentine with Clapsaddle-Garber Associates (CGA); Drainage Clerk, Tina Schlemme.

2. Approve Agenda

McClellan moved, Granzow seconded to approve the agenda as presented. All ayes. Motion carried.

3. Introductions/Attendance

Introductions were made.

4. Open Public Hearing

Hoffman opened the public hearing.

5. Verify Publication

The publication was verified as being published in the Eldora Herald Index on June 12, 2018.

6. Explanation Of Project

The hearing was then turned over to Gallentine who explained the project as outlined in the Engineer's Completion Report. He further explained the project deviations and change orders that resulted from the project. Gallentine recommended that the entire project be walked and reviewed just prior to the expiration of the contract warranty period. The Trustees agreed for Schlemme to remind the Trustees to look at the warranty in 1.5 years.

7. Written Or Verbal Comments/Discussion

Kramer asked to see the financial information for the project in which Schlemme handed out a list of claims paid, as well as, the amounts assessed to all landowners. Kramer stated he did not have any concerns or questions with the information.

8. Damage Claims

No damage claims were submitted.

9. Close Public Hearing

McClellan moved, Granzow seconded to close the public hearing.

10. Possible Action

Granzow moved, McClellan seconded to approve the completion of the project. All ayes. Motion carried.

Granzow moved, McClellan seconded to approve the final pay estimate to Cole Excavating. All ayes. Motion carried.

11. Other Business

None.

12. Adjourn Meeting

McClellan moved, Granzow seconded to adjourn the meeting. All ayes. Motion carried.





COMPLETION REPORT ON IMPROVEMENTS TO MAIN TILE DRAINAGE DISTRICT NO. 72 HARDIN COUNTY, IOWA (PROJECT 6833)



I HEREBY CERTIFY THAT THIS ENGINEERING DOCUMENT WAS PREPARED BY ME OR UNDER MY DIRECT PERSONAL SUPERVISION AND THAT I AM A DULY LICENSED PROFESSIONAL ENGINEER UNDER THE LAWS OF THE STATE OF IOWA

Zoluba PE July 92 018
LEE O. GALLENTINE, P.E. DATE

LICENSE NUMBER: 15745 MY LICENSE RENEWAL DATE IS DECEMBER 31, 2018 PAGES OR SHEETS COVERED BY THIS SEAL: SHOWN ON TABLE OF CONTENTS



OFFICE LOCATIONS

739 Park Avenue Ackley, IA. 50601 Phone: 641-847-3273 Fax: 641-847-2303 16 East Main Street Marshalltown, IA 50158 Phone: 641-752-6701 Fax: 641-752-2849 511 Bank Street Webster City, IA 50595 Phone: 515-832-1876 Fax: 515-832-1932

Completion Report on Improvements to Main Tile Drainage District No. 72 Hardin County, Iowa

Table of Contents	Pg.	1
Report		
Project Timeline	Pg. 2	2
Project Deviations	Pg. 3	3
Final Project Costs	Pg. 3	3
Pending Items	Pg. 4	4
Appendices		
As-Built Plan Sheets	App	. A
Final Pay Estimate	App	. В
Lien Waivers	App	. C

Completion Report on Improvements to Main Tile Drainage District No. 72 Hardin County, Iowa

PROJECT TIMELINE: The Hardin County Board of Supervisors, acting as District Trustees, requested Ryken Engineering to investigate and report concerning repairs and/or improvements to the Main tile of Drainage District No. 72. As a result, Ryken Engineering generated an Engineer's Report dated February 20, 2017 and a Supplement to Engineer's Report dated April 18, 2017 summarizing past improvements and repairs, investigating the necessity and feasibility of repairs and/or improvements to a portion of the existing Main tile of Drainage District No. 72, and presenting opinion of construction costs associated with said repairs and/or improvements. A hearing concerning said report was conducted. As a result of the hearing, the Trustees authorized Ryken Engineering to proceed with completion of project plans and specifications for the improvements to said Main tile and proceed with a bid letting.

Ryken Engineering completed the authorized plans and specifications and a bid letting date of August 30, 2017 was set. The project was advertised and bids were received from qualified contractors. The following bids were received for the polypropylene alternate bid:

1. MD Construction Inc of Garwin, Iowa Bid = \$362,801.50

2. Hall Backhoe and Trenching LLC of Roland, Iowa Bid = \$372,931.60

3. Graff Excavating Inc of Toledo, Iowa Bid = \$478,762.50

The District Trustees identified MD Construction Inc as the lowest responsible bidder along with polypropylene tile with trench compaction, mandrel testing, and CCTV inspection as the preferred material/installation for the improvements to district facilities and awarded the project. The contract was signed on September 8, 2017. Construction activities were started the week of October 2, 2017. Weather and working conditions for this type of construction were favorable (except for the winter months) and the contractor worked until the Main tile was improved and the only work remaining was site cleanup, mandrel testing, and CCTV inspection. This was achieved April 26, 2018 (approximately 2 weeks before the May 11, 2018 contract completion date). The only remaining punchlist item is the removal of the rock/debris in the tile between access structures 1 and 2, but the District Trustees have reached an agreement with MD Construction on how to handle this in the future.

PROJECT DEVIATIONS: - This project followed the authorized plans and specifications fairly well with only the following deviations (for reference, see as-built plan sheets included in Appendix A):

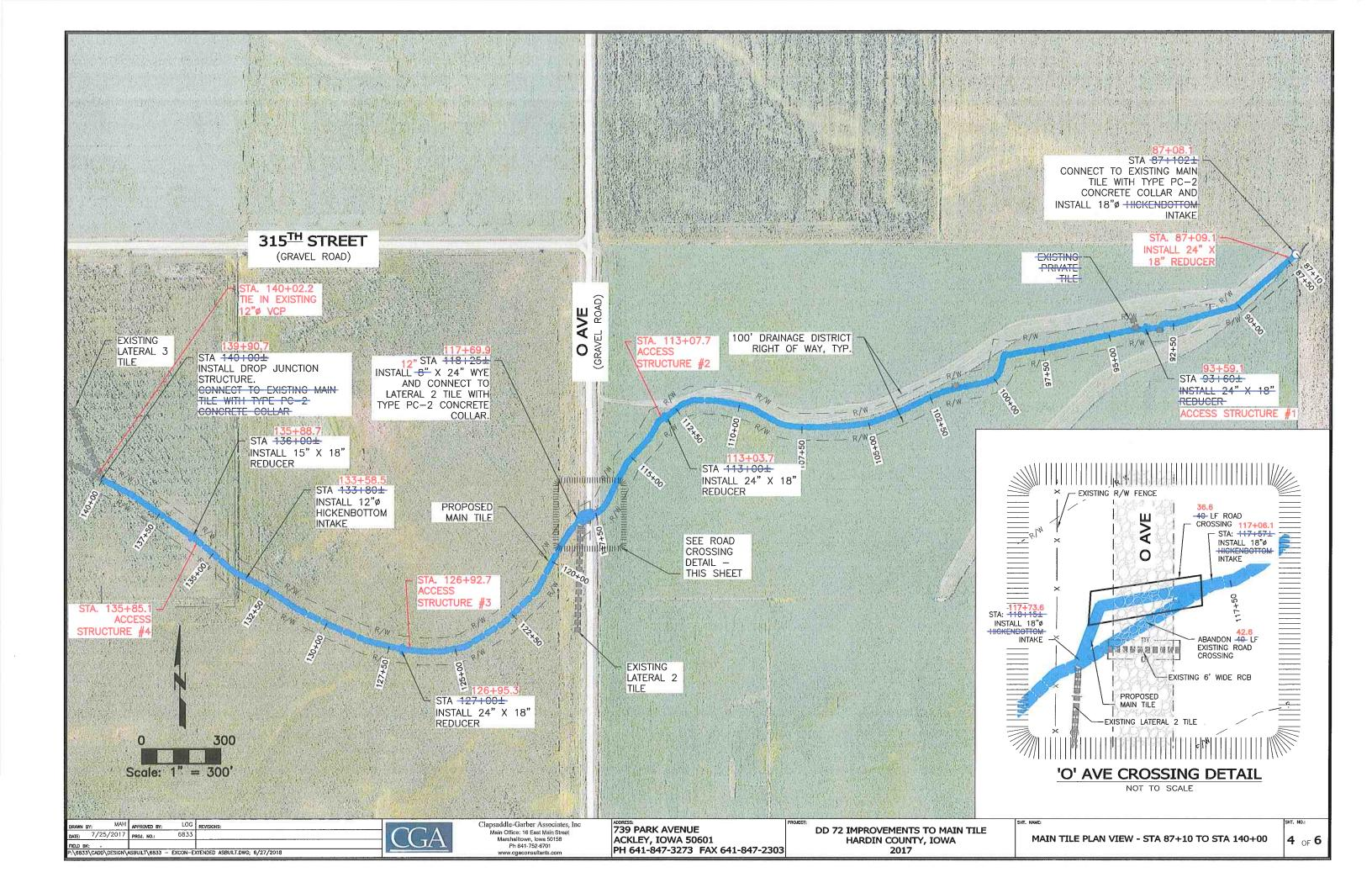
- 1. During construction, contractor requested to use standard tap tees instead of ADS Insertatees. This resulted in a decrease of \$2,875.00
- 2. During construction, contractor requested to payment for additional rock bedding and slower construction rates. This resulted in an increase of \$10,000.00
- 3. During construction, landowners requested that all structures be buried at least 2 feet below ground and only 4 access structures were needed. This resulted in an increase of \$6,875.00
- 4. There were differences between bid quantities and actual installed quantities in some items. This resulted in a decrease of \$8,710.75

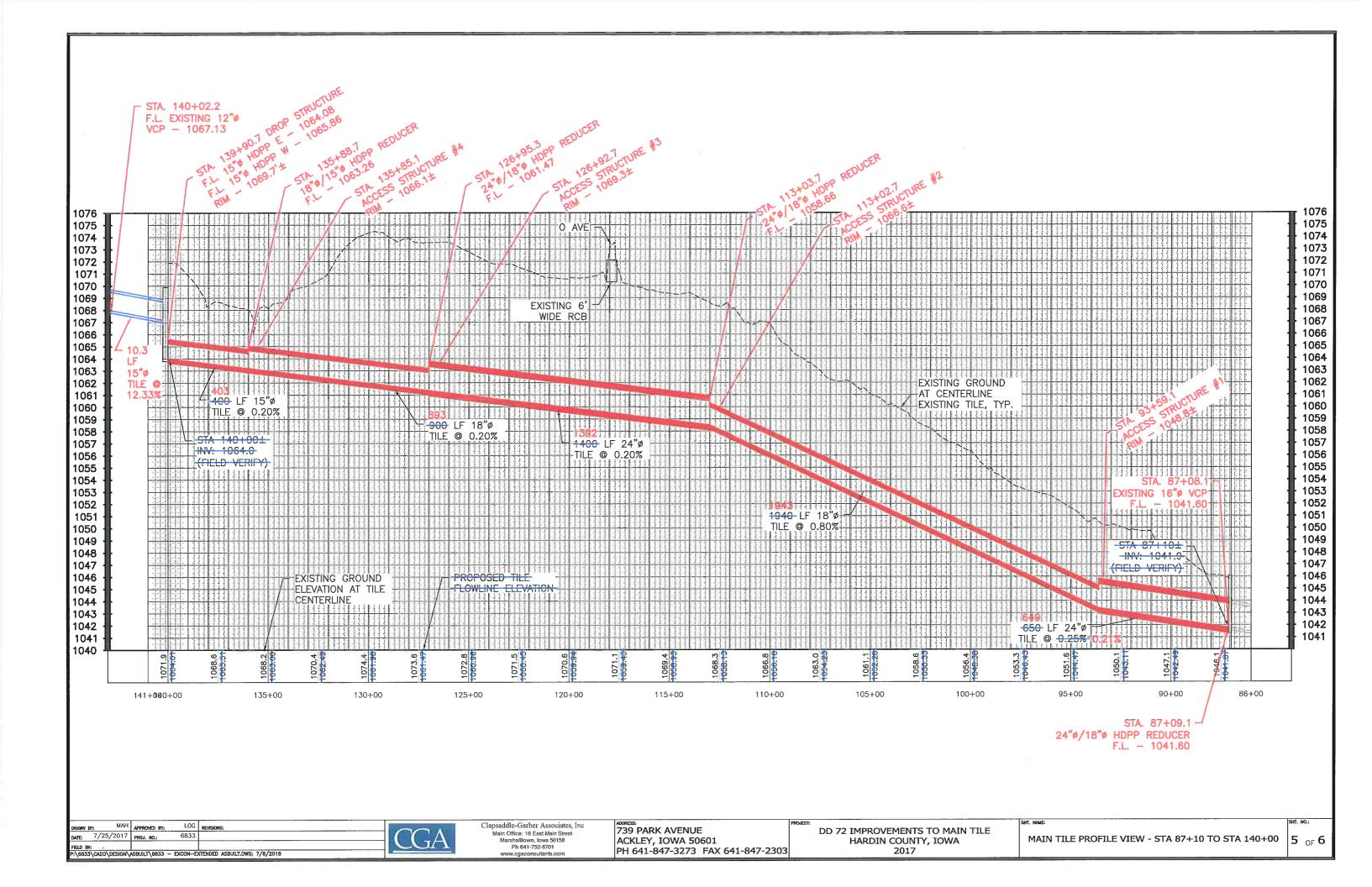
FINAL PROJECT COSTS: - The final project costs for construction (for reference, see final pay estimate included in Appendix B) and engineering (not including repair summaries, reports, or reclassification) are estimated at \$446,931.15 which is approximately \$4,800 above those presented in the above mentioned at the above mentioned hearing. These costs may vary depending upon any damage claims brought forth at the completion hearing. Pending no claims, the costs are as detailed below:

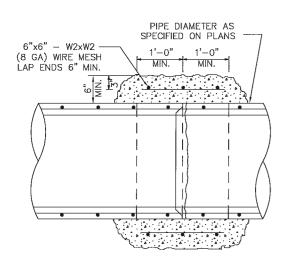
TOTAL PROJECT COST	\$ 4	146,931.15
Engineering	+\$_	78,840.40
Decreased Bid Quantities (Item #3 above)	-\$	8,710.75
Changes to access structures (Item #2 above)	+\$	6,875.00
Additional rock (Item #2 above)	+\$	10,000.00
Change tees (Item #1 above)	-\$	2,875.00
Project Bid by Contractor	\$ 3	362,801.50

The total cost is above those contained in the above mentioned Supplement to Engineer's Report. However, it should be noted that the amount of work by the contractor also exceeded that presented in the above mentioned Supplement to Engineer's Report at the above mentioned hearing (i.e. trench compaction, mandrel testing, and CCTV inspection). It should be noted that the above costs do not include any administrative costs, legal costs, interest on construction warrants, or damage claims.

PENDING ITEMS: - As of the writing of this report, this project is complete in general accordance with the authorized plans and specifications (except the debris/rock as noted above) and lien waivers for suppliers and subcontractors have been submitted by the general contractor (for reference see Appendix C). After the completion hearing, final payment needs to be authorized by the Trustees and the applicable highway authorities should be invoiced for the applicable cost of road crossings. It is my recommendation that the project be accepted. I also recommend that the entire project be walked and reviewed just prior to the expiration of the contract warranty period for any warranty items that may need to be remedied by the contractor. It should be noted that if the Trustees decide to exercise this recommendation, there are no engineering fees included in the above Final Project Costs to cover this service.



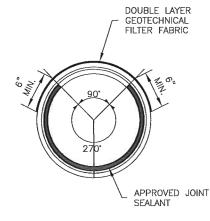




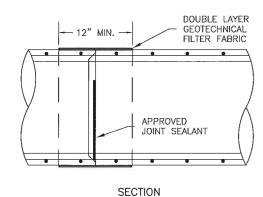
TYPE 2 CONCRETE COLLAR CONNECTION DETAIL

NO SCALE

CONCRETE COLLAR REQUIREMENT
THE OUTER EDGE OF PIPE JOINTS SHALL NOT BE OPENED GREATER THAN 5/16-INCH. IF GREATER THAN 5/16-INCH, A TYPE 2 CONCRETE COLLAR SHALL BE INSTALLED AROUND THE JOINT AT NO ADDITIONAL COST TO THE OWNER



END VIEW



RCP JOINT DETAIL

MAH APPROVED BY: LOG

DATE: 7/25/2017 PROJ. NO.: 6833

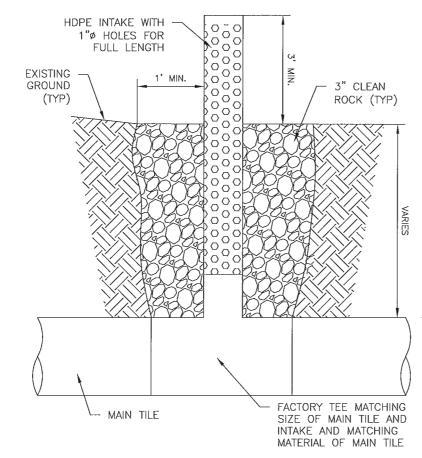
NO SCALE

CLASS | OR || MATERIAL SHALL MEET THE GRADATION OF SUDAS SPECIFICATION SECTION 3010.2.02 OR ENGINEER APPROVED EQUIVALENT TOP OF MEASURE POINT FOR MAXIMUM TRENCH WIDTH PIPE SPRINGLINE COMPLETELY FILL HAUNCH AREA WITH CLASS I OR II MATERIAL COMPACT TO 85% STANDARD LOOSELY PLACED UNCOMPACTED -**PROCTOR** CLASS I OR II MATERIAL DENSITY.

CLASS II MATERIAL BEDDING SHALL BE CONSISTENT WITH THE GRADATION AND OTHER CHARACTERISTICS OF STANDARD AASHTO A1 OR A3 SOIL, A REPRESENTATIVE SAMPLE OF THE MATERIAL AND A GRADATION REPORT OR SUPPLIER'S CERTIFICATION OF COMPLIANGE SHALL BE SUBMITTED TO THE ENGINEER OR APPROVAL PRIOR TO

RCP BEDDING DETAIL

NO SCALE



HICKENBOTTOM INTAKE DETAIL

NO SCALE



Clapsaddle-Garber Associates, Inc Main Office: 16 East Main Street Marshalltown, Iowa 50158 Ph 641-752-6701 www.cgaconsultants.com

739 PARK AVENUE ACKLEY, IOWA 50601 PH 641-847-3273 FAX 641-847-2303

DD 72 IMPROVEMENTS TO MAIN TILE HARDIN COUNTY, IOWA 2017

--- FLdW **ENVELOPE** SLIDE CORRUGATED P.E. TILE A MINIMUM OF 6" OVER END UNDISTURBED OF EXISTING TILE, CONNECT SOIL UNDISTURBED SOIL WITH TYPE 2 CONCRETE COLLAR OR ENGINEER APPROVED EQUIVALENT CONNECT PRIVATE TILE TO DISTRICT TILE HAND SHAPE TRENCH WITH ADS INSERTATEE OR ENGINEER FOR P.E. TILE TO INSURE UNDISTURBED SOIL SUPPORT LOWER 1/2 OF TILE PERIMETER OR BED ON CRUSHED STONE FILL CONNECTIONS TO THE PIPE AT BOTH ENDS MAY BE MADE WITH A
MANUFACTURED POLYETHYLENE INTERNAL SNAP COUPLER INSERTED FULLY INTO AND THOROUGHLY TAMP SOIL ENVELOPE COLLARS NOT REQUIRED WITH POSITIVE LOCKED CONNECTION, BUT COMPACTED SECTION A-A

- FIELD TILE

PRIVATE TILE CONNECTION DETAIL

THE PIPE AND WRAPPED WITH GEOTECHNICAL FILTER FABRIC, CONCRETE

CRUSHED ROCK FULLY SURROUNDING THE CONNECTION IS REQUIRED

FOR PRIVATE TILE UP TO 10" DIAMETER NO SCALE

USE NON-PERFORATED

APPROVED EQUIVALENT

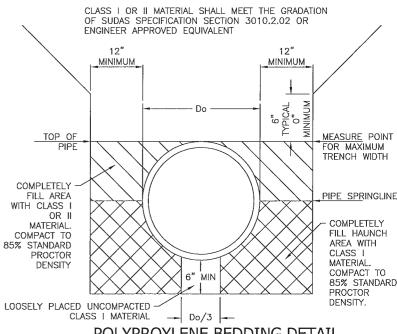
CORRUGATED P.E. DRAIN TILE.

AS BUILT TILE DATA

CONCRETE COLLAR EXCEPTION

TRENCH WALLS

STA	SIDE	SIZE	MATERIAL	CONNECTION BY	NOTES
87+15.7	R	10"	SW HDPE	18"X24"X24" TEE	
87+73.2	L	5"	SW HDPE	6" TAP TEE	
92+40.6	L	4" AND 6"	SW HDPE	6" TAP TEE	
93+05.3	L	6"	CONCRETE	6" TAP TEE	
94+17.8	R	6"	CONCRETE	6" TAP TEE	
95+29.3	L	6"	VCP	6" TAP TEE	
95+77.2	Ł	5"	CONCRETE	6" TAP TEE	
98+34	R	4"	VCP	6" TAP TEE	
100+56.1	R	4"	SW HDPE	NOT	PLUGGED
101+19.8	R	4"	SW HDPE	6" TAP TEE	
103+94.8	R	4"	VCP	NOT	FULL OF MUD
107+14.9	L	4"	VCP	NOT	3/4 FULL OF MUD
111+57.6	R	12"	VCP	12"X18"X18" TEE	
112+25.7	R	5"	SW HDPE	6" TAP TEE	
115+50.7	L&R	4"	VCP	NOT	1/2 FULL OF MUD
116+13.8	R	4"	VCP	NOT	1/2 FULL OF MUD
116+35.7	L	4"	VCP	NOT	1/2 FULL OF MUD
117+06.8	L	8"	VCP	8" SPLIT BAND TEE	
117+46.4	L	10"	VCP	NOT	FULL OF MUD
117+69.9	L	8"	VCP	12"X24"X24" TEE	LATERAL 2 TILE
117+74.3	L	6"	VCP	6" TAP TEE	
117+73.1	R	6"	VCP	6" TAP TEE	
118+37.3	R	6"	SW HDPE	6" TAP TEE	
119+34.5	R	5"	VCP	6" TAP TEE	
119+83.2	R	12"	VCP	12" SADDLE TEE	
125+03.7	L	7"	VCP	8" SADDLE TEE	
130+82.5	R	6"	VCP	6" TAP TEE	
132+63.7	L	6"	CONCRETE	6" TAP TEE	
133+56.1	L	8"	SW HDPE	8" SADDLE TEE	
137+55.9	R	4"	SW HDPE	NOT	PLUGGED
138+49.5	L	4"	SW HDPE	6" TAP TEE	
139+54.5	R	7"	VCP	8" SADDLE TEE	



POLYPROYLENE BEDDING DETAIL

CLASS II MATERIAL BEDDING SHALL BE CONSISTENT WITH THE GRADATION AND OTHER CHARACTERISTICS OF STANDARD AASHTO A1 OR A3 SOIL. A REPRESENTATIVE SAMPLE OF THE MATERIAL AND A GRADATION REPORT OR SUPPLIER'S CERTIFICATION OF COMPLIANCE SHALL BE SUBMITTED TO THE ENGINEER OR APPROVAL PRIOR TO DELIVERY TO SITE.

DETAILS

6 OF 6

PAY ESTIMATE NO. 6 (FINAL)

Improvements to Main Tile DD 72 PROJECT NUMBER 6833 7/3/2018

CONTRACTOR M D Construction Inc 1322 Hwy E27 Garwin, IA 50632 OWNER Hardin County Supervisors Acting as Trustees of DD#72 1215 Edgington Ave., Suite 1 Eldora, Iowa 50627

ENGINEER Clapsaddle-Garber Associates, Inc 739 Park Avenue Ackley, Iowa 50601

MAIN PP ALTERNATE BID							
Item		Estimated			Unit		Extended
No.	Description	Quantity	<u>Unit</u>		<u>Price</u>		<u>Price</u>
							
201	24" Ø Polypropylene Tile	2010	LF	1964	\$ 52.00	\$	102,107.20
202	18" Ø Polypropylene Tile	2840	LF	2834	\$ 44.50	\$	126,090.75
203	15" Ø Polypropylene Tile	400	LF	414.4	\$ 20.00	\$	8,288.00
204	24" Ø Polypropylene Tile Road Crossing	40	LF	36.6	\$ 100.00	\$	3,660.00
205	8" X 24" Polypropylene Wye	1	EA	1	\$ 1,360.00	\$	1,360.00
206	18" X 24" Polypropylene Eccentric Reducer	3	EA	1	\$ 926.00	\$	926.00
207	15" X 18" Polypropylene Eccentric Reducer	1	EA	1	\$ 625.00	\$	625.00
208	Type PC-2 Concrete Collar	3	EA	2	\$ 600.00	\$	1,200.00
209	Private Tile Connection	23	EA	23	\$ 375.00	* \$	8,625.00
210	18" Ø Hickenbottom Intake	3	EA	3	\$ 2,286.00	\$	6,858.00
211	12" Ø Hickenbottom Intake	1	EA	1	\$ 1,434.00	\$	1,434.00
212	Drop Junction Structure	1	EA	1	\$ 4,935.00	^ \$	4,935.00
213	Road Ditch Grading	4	STA	1	\$ 800.00	\$	800.00
214	Exploratory Excavation	2	HR	2	\$ 250.00	\$	500.00
215	Intake Removal	3	EA	1	\$ 250.00	\$	250.00
216	Tile Removal	5290	LF	5248	\$ 3.00	\$	15,744.30
217	Tile Abandonment	40	LF	42.9	\$ 65.00	\$	2,788.50
218	Permanent Seeding	0.2	AC	0.1	\$ 2,400.00	\$	240.00
219	Seeding Warranty	1	LS	1	\$ 4,000.00	\$	4,000.00
220	Traffic Control	1	LS	1	\$ 3,750.00	\$	3,750.00
221	Locate Existing Main Tile	52.9	STA	52.8	\$ 85.00	\$	4,488.00
222	Mandrel Testing of Tile	5290	LF	5248	\$ 3.00	\$	15,744.30
223	CCTV Inspection of Tile	5290	LF .	5248	\$ 4.00	\$	20,992.40
224	Trench Compaction	52.9	STA	52.48	\$ 300.00	\$	15,744.30
225	Mandrel and CCTV Access Point	4	^EA .	4	\$ 1,735.00	^_\$_	6,940.00
226**	Add'l Rock and Slower Construction	1	LS .	1	\$ 10,000.00	\$	10,000.00
Y 1		T0T		DIV GOL (D		т ф	260,000,75
	reviewed the work claimed to be	101	AL WO.		LETED TO DAT	•	368,090.75
	eted by the Contractor as reflected		111077		% RETENTION	\$	260,000,55
	and recommend payment of \$\\ 36,809.08		AMOU		ESS RETENTIO		368,090.75
to the (Contractor			PR	EVIOUSLY PAI	n_\$	331,281.68
10	Magazin	•	4 3 401	ייי אל או או	AT THE THAT	φ	26,000,00
	Lee Gallentine, Project Engineer		AMO	ONI DUE	AT THIS TIME		36,809.08

^{* -} Approved as part of Change Order #1

^{^ -} Approved as part of Change Order #3



^{** -} Approved as part of Change Order #2

Project/ Owner	Contractor / Supplier			
Project: Improve ments to Main Drainage tile District 72	Name: Midwest Pipe Supply tax			
Address: Hardin County	Address: 1/196 265m St Clear Cake In 50428			
Owner: Trustices of Drawage District 72	Contractor Licence: Contract Date: / /			
TO ALL WHOM IT MAY CONCERN:				
For good and valuable consideration, the receipt and sufficiency of which is hereby acknowledged, the undersigned Contractor hereby waives, discharges, and releases any and all liens, claims, and rights to liens against the above-mentioned project, and any and all other property owned by or the title to which is in the name of the above-referenced Owner and against any and all funds of the Owner appropriated or available for the construction of said project, and any and all warrants drawn upon or issued against any such funds or monies, which the undersigned Contractor may have or may hereafter acquire or possess as a result of the furnishing of labor, materials, and/or equipment, and the performance of Work by the Contractor on or in connection with said project, whether under and pursuant to the above-mentioned contract between the Contractor and the Owner pertaining to said project or otherwise, and which said liens, claims or rights of lien may arise and exist. The undersigned further hereby acknowledges that the sum of Dollars (\$				
claims, and demands which the Contractor may ha with said contract or project.	ve or assert against the Owner in connection			
	Dated this 4 day of June 2018			
Witness to Signature:	Midwest Pipe Supply Fre.			
Wendy M. Face, Officer	By: Burlandoll			
	Title: Maragen,			

LIOIACA OMUAL	Contractor / Scape inco
Project: For prove ments to Main Drainage tile District 72	Name: Follows
Address: Hardin County	Address: Nople Gove M
Owner: Trustees of Drainage District 72	Contractor Licence: Contract Date: / /
TO ALL WHOM IT MAY CONCERN:	
For good and valuable consideration, the receipt a acknowledged, the undersigned Contractor hereby all liens, claims, and rights to liens against the abordoperity owned by or the title to which is in the narragainst any and all funds of the Owner appropriate construction of said project, and any and all warragfunds or monies, which the undersigned Contractor possess as a result of the furnishing of labor, mater of Work by the Contractor on or in connection with the above-mentioned contract between the Contractor otherwise, and which said liens, claims or rights	y waives, discharges, and releases any and overmentioned project, and any and all other me of the above-referenced Owner and ed or available for the or available for the or may have or may hereafter acquire or erials, and/or equipment, and the performance is said project, whether under and pursuant to accordance the country of the cou
The undersigned further hereby acknowledges the Dollars (\$) constitutes the enticonnection with said project whether under said or said sum to the Contractor will constitute payment claims, and demands which the Contractor may he with said contract or project.	re unpaid balance due the undersigned in ontract or otherwise and that the payment of in full and will fully satisfy any and all liens, ave or assert against the Owner in connection
	Dated this 4 day of Jore 20 18
Witness to Signature: Anu COU	By: ferra Contractor By: feely My Title: Ceely Mg.

Project/ Owner	Contractor / Supplier
Project: France ments to Main Drainage tile District 72	Name: Brown Supply Co
Address: Hardin County	Address: 23937 FACH ARE AMES, TA. SOOID
Owner: Trustees of Drawage District 7)	Contractor Licence: Contract Date: / /
TO ALL WHOM IT MAY CONCERN:	
For good and valuable consideration, the receipt a acknowledged, the undersigned Contractor hereby all liens, claims, and rights to liens against the aboproperty owned by or the title to which is in the nar against any and all funds of the Owner appropriate construction of said project, and any and all warraifunds or monies, which the undersigned Contractor possess as a result of the furnishing of labor, mater of Work by the Contractor on or in connection with the above-mentioned contract between the Contractor or otherwise, and which said liens, claims or rights. The undersigned further hereby acknowledges that	waives, discharges, and releases any and ve-mentioned project, and any and all other me of the above-referenced Owner and ed or available for the ats drawn upon or issued against any such ar may have or may hereafter acquire or erials, and/or equipment, and the performance said project, whether under and pursuant to ctor and the Owner pertaining to said project of lien may arise and exist.
Dollars (\$) constitutes the entire connection with said project whether under said consaid sum to the Contractor will constitute payment claims, and demands which the Contractor may have the said contract or project.	in full and will fully satisfy any and all liens.
	Dated this 944_day of May 20/8
Witness to Signature Duck A Devotor 5-9-18	Brewn Supply Co Contractor By: Resident
	Title: //ETMW ()

runci onu

Contractor / 5- Piller

CONTRACTOR'S FINAL RELEASE AND WAIVER OF LIEN

Project/ Owner

Project: The project sto plant	Name: Concrete Inc.			
Address: Herdan County	Address: 1710 E. Main St			
Owner: Trustees of Derige Dutrict 7)	Contractor Licence: Contract Date: / /			
TO ALL WHOM IT MAY CONCERN:				
For good and valuable consideration, the receipt and sufficiency of which is hereby acknowledged, the undersigned Contractor hereby waives, discharges, and releases any and all liens, claims, and rights to liens against the above-mentioned project, and any and all other property owned by or the title to which is in the name of the above-referenced Owner and against any and all funds of the Owner appropriated or available for the construction of said project, and any and all warrants drawn upon or issued against any such funds or monies, which the undersigned Contractor may have or may hereafter acquire or possess as a result of the furnishing of labor, materials, and/or equipment, and the performance of Work by the Contractor on or in connection with said project, whether under and pursuant to the above-mentioned contract between the Contractor and the Owner pertaining to said project or otherwise, and which said liens, claims or rights of lien may arise and exist.				
The undersigned further hereby acknowledges that the Concentration with said project whether under said consaid sum to the Contractor will constitute payment claims, and demands which the Contractor may have with said contract or project. Witness to Signature:	re uhpaid balance due the undersigned in ontract or otherwise and that the payment of in full and will fully satisfy any and all liens,			
Sa. W.	The Kill			
- Ma	by: / C			
	Title: Manage			

Project/ Owner	Contractor / Supplier
Project: Fre prove ments to Main	Name: <u>behice Quantes</u>
Address: Hardin County	Address: 28/0/4 W Hay S 62 12 mon, IN 90358
Owner: Trustics of Dewage District 7)	Contractor Licence: Contract Date:
TO ALL WHOM IT MAY CONCERN:	
For good and valuable consideration, the receipt a acknowledged, the undersigned Contractor hereby all liens, claims, and rights to liens against the abo property owned by or the title to which is in the nar against any and all funds of the Owner appropriate construction of said project, and any and all warrar funds or monies, which the undersigned Contracto possess as a result of the furnishing of labor, mate of Work by the Contractor on or in connection with the above-mentioned contract between the Contractor otherwise, and which said liens, claims or rights	waives, discharges, and releases any and ve-mentioned project, and any and all other ne of the above-referenced Owner and ed or available for the nts drawn upon or issued against any such r may have or may hereafter acquire or rials, and/or equipment, and the performance said project, whether under and pursuant to ctor and the Owner pertaining to said project
Dollars (6 <u>41), 836, 47</u>) constitutes the entire connection with said project whether under said consaid sum to the Contractor will constitute payment in claims, and demands which the Contractor may hawith said contract or project.	hrky Six In Mand and Sur Scun Confs e unpaid balance due the undersigned in ntract or otherwise and that the payment of in full and will fully satisfy any and all liens, we or assert against the Owner in connection
	Dated this 6 day of July 20/8
	By: Market Market
	Title: // // Al/neg



Project/ Owner	Contractor / Supplier
Project: Toprove ments to Main Drawage The District 72	Name:
Address: Hardin County	Address:
Owner: Trustices of Drange District 7)	Contract Date: / /
TO ALL WHOM IT MAY CONCERN:	
For good and valuable consideration, the receipt a acknowledged, the undersigned Contractor hereby all liens, claims, and rights to liens against the abo property owned by or the title to which is in the nar against any and all funds of the Owner appropriate construction of said project, and any and all warrar funds or monies, which the undersigned Contracto possess as a result of the furnishing of labor, mate of Work by the Contractor on or in connection with the above-mentioned contract between the Contra or otherwise, and which said liens, claims or rights. The undersigned further hereby acknowledges that	waives, discharges, and releases any and ve-mentioned project, and any and all other ne of the above-referenced Owner and ed or available for the ats drawn upon or issued against any such r may have or may hereafter acquire or rials, and/or equipment, and the performance said project, whether under and pursuant to ctor and the Owner pertaining to said project of lien may arise and exist.
Dollars (\$) constitutes the entire connection with said project whether under said consaid sum to the Contractor will constitute payment claims, and demands which the Contractor may hawith said contract or project.	in full and will fully satisfy any and all liens,
	Dated this / day of Jone 20/8
Witness to Signature:	TEAM Services, Inc., Contractor
San Spencer 6-1-18	By: Application
4	Title: President

Project/ Owner	Contractor / Supplier
Project: Improve ments to Main Drainage tile District 72	Name:
Wraining + tile District 72	
Address: Hardin County	Address:
Owner: Trustees of Drainage District 72	Contractor Licence: Contract Date: / /
TO ALL WHOM IT MAY CONCERN:	
For good and valuable consideration, the receipt a acknowledged, the undersigned Contractor hereby all liens, claims, and rights to liens against the abo property owned by or the title to which is in the nar against any and all funds of the Owner appropriate construction of said project, and any and all warrar funds or monies, which the undersigned Contractor possess as a result of the furnishing of labor, mater of Work by the Contractor on or in connection with the above-mentioned contract between the Contractor or otherwise, and which said liens, claims or rights. The undersigned further hereby acknowledges that	waives, discharges, and releases any and ve-mentioned project, and any and all other me of the above-referenced Owner and ed or available for the ents drawn upon or issued against any such er may have or may hereafter acquire or erials, and/or equipment, and the performance said project, whether under and pursuant to ctor and the Owner pertaining to said project of lien may arise and exist.
Dollars (\$ 1898.90) constitutes the entire connection with said project whether under said constitute payment claims, and demands which the Contractor may have the said contract or project.	ontract or otherwise and that the payment of in full and will fully satisfy any and all liens,
	Dated this 20 day of 6 20/8
Witness to Signature:	Contractor
101	
A Jane Mary	By Dord & C. Olite
IS JULY	Title: Pres.



Drainage Work Order Request For RepairHardin County

Date:	7/3/2018				
Work Order #:	W000000215				
Drainage District:	Drainage Districts \DD 52 (51078)				
Sec-Twp-Rge:	33-87-21	Qtr Sec:	NE		
Location/GIS:	87-21-33-276-004				
Requested By:	Tracy Below				
Contact Phone:	(641) 485-3396				
Contact Email:					
Landowner (if different):	Piel Manufacturing Co	0			
Repair labor, material	out of the intake wes	t of apartm	ents. The area is u	eer, Taylor Roll, that water is boiling nder water and he is losing his hay the loop.	
Repaired By:				Date:	
Please reference work order # and send statement for services to:			services to:	Hardin County Auditor's Office Attn: Drainage Clerk 1215 Edgington Ave, Suite 1 Eldora, IA 50627 Phone (641) 939-8111 Fax (641) 939-8245	
For Office Use Only					
Approved:				Date:	

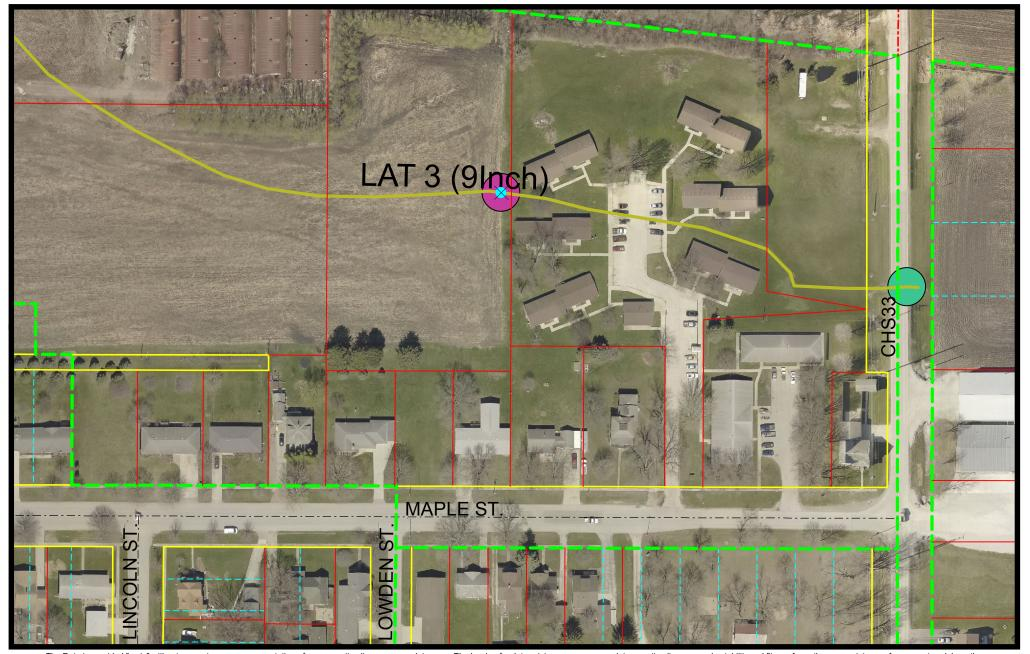


Hardin County Auditor's Office



0 0.01 0.02 0.04 0.06 0.08 Miles

Date: 7/3/2018



DRAINAGE DISTRICT 143 MINUTES

June 14, 2017

DD 143 – McDowell requested payment minus seeding warranty to be paid for the project with the Radcliffe Golf Course. It was discussed that there are three locations where water is ponding, two west of the golf cart path and one east of the path. McDowell stated he consulted with Chris at the NRCS if an erosion control mat would help and it was possible, but not certain. McDowell further explained that he could add dirt, seed and the control mat but couldn't guarantee that it will take because the area is so flat. Granzow stated that the ponding is there because the path is too high, so why would the expense to fix the area be the responsibility of the drainage district. The solution of intakes was discussed, but Granzow again explained that it would need to be between McDowell's and the golf course. Wykle explained that it did not pond at this area before and they were told the golf course would look just as it did before the project, so didn't understand why they would be responsible for fixing it. McDowell offered a compromise with Wykle. McDowell & Sons would install the intakes at no charge and will level the area if the golf course does the rest of the seeding. Wykle stated he would be okay with that but needs to approve it with his board first. It was discussed that the intake installation would only take a day and the seeding would probably be done after Labor Day. The Trustees agreed that the intakes will be the property of the golf course and it will be their responsibility to maintain it, not the districts.



Drainage Work Order Request For Repair Hardin County

Date:	4/27/2018	
Work Order #:	WO00000209	
Drainage District:	Drainage Districts \DD 25	
Sec-Twp-Rge:	27-86-22 Qtr Sec: NW	
Location/GIS:	86-22-27-100-004	
Requested By:	Leland Coburn	
Contact Phone:	(515) 291-0453	
Contact Email:		
Landowner (if different):		
Description:	Blowout on Lateral 3 tile just NW of windmill & would like a call when they come out. Has spoke the area & available to fix. (This may be included	n with Kent Hall & he is familiar with
Repair labor, materials	and equipment:	
Repaired By:		Date:
Please reference work	order # and send statement for services to:	Hardin County Auditor's Office Attn: Drainage Clerk 1215 Edgington Ave, Suite 1 Eldora, IA 50627 Phone (641) 939-8111 Fax (641) 939-8245
or Office Use Only		*
Approved:		Date:



Drainage District:

#25

Investigation Summary:

- Landowner in NW¼ Section 27, Township 86 North, Range 22 West reported blowout on Lateral 3 tile on the west side of the railroad right of way.
- Visual observation found a 4' diameter sinkhole/blowout upstream of the broken intake in area of ponding in the field upstream of said railroad. Sinkhole/blowout is partially filled with water and contains two collapsed or partially collapses 10" VCP tiles (one above the other, one of which assumed to be Lat 3 tile.).
- On the upper tile, running locator cable upstream from the sinkhole revealed an obstruction, believed to be soil. The downstream direction was found to be open.
- On the lower tile, running locator cable upstream from the sinkhole found the tile to be open. Running downstream revealed an obstruction, believed to be collapsed tile.

Contractor Time and Materials (spent while CGA was on-site):

None as only visual observation was performed.

Additional Actions Recommended:

Although it is unclear which tile in the sinkhole/blowout is district tile, the sinkhole/blowout is only 50' upstream of the end of the project currently under contract. Therefore, it is recommended that the length of tile to be replaced as part of the project be expanded by 70' and the tile in the sinkhole/blowout repaired at the same time.


It should also be noted that visual observation found a 6' diameter x 1%' deep depression in railroad berm and a 1' diameter x %' deep depression in railroad ballast rock. Both are on district tile route as part of the project currently under contract.




CONSTRUCTION ENGINEERING OBSERVATION REPORT	DATE:	5/11/18
	DAYS OF WEEK:	SMTWTFS
PROJECT NUMBER:	- SHEET NO.	· OF
COUNTY, ROUTE, ROAD:	SIBSI NO.	· OF
LOCATION: S. GARAZN CITY, W. UP.RR.		
DESCRIPTION OF WORK AND MATERIAL USED F NAME, ITEM NO. AND LOCATION		INCLUDING CONTRACTOR/SUI
DROVE TO WET POND AREA WITH INTHIS	1	
WAYERD TO INTACK, SINK HOLE ON SIDE OF	<u>*</u>	
WALKED dans The ROUTE TO SEC	,	
deep depression in Bram, Also For		
BRUNST ROCKE TIES ON W. SION RAIL.		
BR BALPET ROCK. INTAKE IM SURK IS INSI		
CONDO LELAND COBURN, LEFT MESSAGE.		•
	Ţ	
40 Hora . 355,	OLO GADRE INTAKE	· · · · · · · · · · · · · · · · · · ·
2 10't True		
INTAKE		
POND BALLA WET	LATH ON THE LINE	
	X	•
6'\$	GAT 3	•
Houses	73	
O. C.		
	>	
There is a late of the same of		Forms Hora 355'NW.
PROBLEM 15 UNDER RR TRACKS	TO N. OF INTAKE,	
INSIGNATION IS UNDER ON TRACES	IT HAS 2 10° Trus	3' desep, BOTH RUNNING.
	7	On THEIS COUPDED
	9	Bottom The 15 Paretony
		Courpsie
I Certify that the work described in this report was incorpor		ess otherwise noted.
Observer's Signature:	Date Prepared:	5/11/18
Reviewed by:	Engineer	
		Date Reviewed













DAYS OF WEEK:	SMTWTFS
- SHEET NO.	·, OF
_	
	CLUDING CONTRACTOR/SUI
SET UP	
-	·
FULL OF MUD (121-124	1) Fire of mopp
(113) 1 HIGH TILE 10"	
	•
•	
\$ St.	- 7
MO NOTE	
(1)	2
7 3	•
133	
3.44	
	A South
	4
1	
	•
	1
	5/17 /18
Engineer	*
	Ronning 34 Fore SET UP (121-124) Free of Mup (121-124) The High Time (112-120) The Date Prepared:

6501 DD25 5-17-18RB
113,3548774.972,4949252.686,1173.857,TOP CLAY10"
114,3548773.832,4949252.716,1172.922,FL CLAY10"
115,3548774.290,4949251.485,1172.125,FL CLAY10"
116,3548774.468,4949251.638,1172.997,TOP CLAY10"
117,3548764.726,4949251.280,1176.692,GS HIGH TILELOCATE
118,3548738.374,4949246.471,1176.668,GS HIGH TILELOCATE
119,3548702.185,4949236.360,1176.417,GS HIGH TILELOCATE
120,3548658.861,4949228.161,1176.193,GS HIGH TILELOCATE
121,3548777.893,4949253.596,1176.710,GS HIGH TILELOCATE
122,3548781.175,4949254.039,1176.772,GS HIGH TILELOCATE
123,3548790.912,4949257.286,1176.729,GS HIGH TILELOCATE
124,3548802.127,4949261.229,1176.876,GS HIGH TILELOCATE
125,3548780.617,4949254.849,1176.883,GS LOW TILELOCATE
126,3548791.540,4949254.849,1176.883,GS LOW TILELOCATE
127,3548813.703,4949264.244,1177.130,GS LOW TILELOCATE
128,3548827.140,4949270.764,1176.931,GS LOW TILELOCATE
129,3548866.383,4949298.404,1177.355,GS LOW TILELOCATE
130,3548886.383,4949298.404,1177.355,GS LOW TILELOCATE
131,3548918.851,4949316.218,1177.523,GS LOW TILELOCATE
132,3548257.577,4949583.342,1174.851,SINK HOLE INBALAST
133,3548258.145,4949589.613,1177.439,SINK HOLE INBALAST



Drainage Work Order Request For Repair Hardin County

Date:	4/2/2018			
Work Order #:	W000000206	water the state of		
Drainage District:	Drainage Districts \D	D 34		
Sec-Twp-Rge:	20-86-22	_ Qtr Sec:	SE SW	
Location/GIS:	86-22-20-300-005			
Requested By:	Craig Johnson			
Contact Phone:	(515) 290-9706			
Contact Email:				
Landowner (if different):				
Repair labor, material:	There's a very wet spetthe "bend".	ot located o	n the east side o	ng the construction of the open ditch. of the ditch just north of the road on
Repaired By:				Date:
Please reference work	order#and send state	ement for s	ervices to:	Hardin County Auditor's Office Attn: Drainage Clerk 1215 Edgington Ave, Suite 1 Eldora, IA 50627 Phone (641) 939-8111 Fax (641) 939-8245
Approved:				Doto
-1-1				Date:



Auditor's Office Hardin County

0.11 0.0275 0.055

0.22 Miles

Date: 4/2/2018



The Data is provided "as is" without warranty or any representation of accuracy, timeliness or completeness. The burden for determining accuracy, completeness, timeliness, merchantability and fitness for a particular purpose. The requester advandedges and accepts the limitations of the Data. There are no implied warranties of merchantability or fitness for a particular purpose. The requester advandedges and accepts the limitations of the Data, including the fact that the Data is dynamic and is in a constant state of maintenance, correction and update. Cadastral Data represents land ownership, but does not define it. This Data not realize a least a constant state of maintenance, correction and update. Cadastral Data represents land ownership, but does not define it. This Data have not realized a least section and update.

Investigation Summary:

- Landowner located in SE¼ SW¼ of Section 20, Township 86 North, Range 22 West reported wet spots on east bank (indicating possible private tile that did not get outleted) along newly constructed main open ditch.
- Visually searched area and found following potential issues along main open ditch that may need attention:
 - 1. There is a 150'± x 20'± spot on the east side of the main open ditch that appears to be wetter than surrounding ground area, but no water is coming out of ground.
 - 2. Near north end of the main open ditch, there is a 50 feet long area on the west ditch bank that may be the start of a sluff.
 - 3. Near north end of the main open ditch, there are some grass islands in the flowline of the main open ditch.
 - 4. The clay tile that runs under County Highway D65 is partially collapsed.
 - 5. The concrete tile that runs under County Highway D65 is misaligned and is eroding soil.
 - 6. Approximately 5 cubic yards of concrete bank armor on the north side of County Highway D65 just east of the culvert has started to settle.
 - 7. A sand bar on the south side of County Highway D65 which is half as high as the flowline of the existing tiles has started to form.

<u>Contractor Time and Materials (spent while CGA was on-site):</u>

None as only a visual observation was performed.

Additional Actions Recommended:

The following are our recommendations relative to the above:

- It is not obvious that there is a unoutleted tile at the wet spot identified in 1 above. The only way to know for sure would be to excavate area with backhoe.
- The slough area identified in 2 above should be monitored to see if it worsens. If it does, the sluff area should be repaired.
- The grass islands identified in 3 above should be monitored to see if they worsen. If they do, they should be removed.
- Items 4 through 7 identified above should be reviewed after the Secondary Roads Department removes the tiles and install the box culvert. If any of these items are still in existence after that, then they should be addressed.




ODSERVATION REPORT	DAYS OF WEEK:	SMTWTF
PROJECT NUMBER:	- SHEET NO.	OF
COUNTY, ROUTE, ROAD:	SIMMI NO.	, or 1
LOCATION:		
		2
DESCRIPTION OF WORK AND MATERIAL USED FO		•
NAME, ITEM NO. AND LOCATION ARRUNG 911	DO A.M., WALKED ALENO	Top BANK ON W. SIDE TO
SEE POSSIBLE TALE FLOW ON R. SIDES SAW NO	THING RUNNING, OR 19	E FLOW, WALKED AROND
THE OWNERS AND SURVEYO TO SOUTH ON E. SID	de goendira, Abar	5' ABOUR WATER EL.
Found Lots OF CLAMP SPOTS, BUT NO RUMINON	6 THE WATER.	•
B/7		
NEEDS TO BE	- GRASS ISLAMOS SHOURD	BR REMOVED
C CONTROLL OF THE CONTROL OF THE CON		•
		•
		5' A COVE WATER LINE,
0000	MOST TOT SAMO SAM	EM, FOUND NO KUNNING WATER
CROIG , HE SAID		
E. OF TIB OF DITCH		•
IS STANDING.		
	CONC. TILE	OWADED AND BURIED, CAN'T TAKE WATER
	10000	
<u> </u>	1 2 2 2 2 2 2 2 2 2 2 2 2 2 2 2 2 2 2 2	Acres (G)
		5 cy SKTIKUMENT UNDER ARMOR O
	Go. A	huy D65
EUD. BAR		COMING THAU NEWSR JACK BORR CASING
Eup. Brax Grans Corp	059	
		40 Boxt - Six @ 12 pipe FLEY. FEB. CASING CAS
MANJOR FARMER COULD FLAR SPOT WHERE		drain out
WATER WAS RUNNING STOTHER PROBLEMS		•
OULD WORK TOURTHUR TO BURSTANTHING SLOW SOWN	131	
drainhor.		
I Certify that the work described is this report was incorpor	rated into this contract unle	ess otherwise noted.
Observer's Signature:	Date Prepared:	4/17/18
Reviewed by:	Engineer	
L		Date Reviewed

Users\Ryken Standard Forms and Procedures\Company Forms\Construction Engineering Observation Report (1)


DATE:

CONSTRUCTION ENGINEERING












DATE: CONSTRUCTION ENGINEERING **OBSERVATION REPORT** DAYS OF WEEK: PROJECT NUMBER: SHEET NO. COUNTY, ROUTE, ROAD: LOCATION: DESCRIPTION OF WORK AND MATERIAL USED FOR EACH OPERATION, INCLUDING CONTRACTOR/SUB NAME, ITEM NO. AND LOCATION LONG REACH BACKHOR MAY I Certify that the work described in this report was incorporated into this contract unless otherwise noted. Observer's Signature: Date Prepared: Reviewed by: Engineer

Date Reviewed







Date	12/4/2017							Work Orde	r# <u>201</u>
District # .55-	According to the solid and cold the solid cold to the cold the solid terms of the solid t	Lateral	. 12 =			Fund	#		51085
refu Come (an ign) to		Section	ternares provin	Twp	86	Rge _	22	Qtr Sec	NW1/4
Repair Requested B	y Jerry Hindman	nanishka um nanigka uminikaka kinini yantuluka fi julika kizulak julika kizulak mesak kibasti 1.15.00							
Address		normalista ana manggan manggan manggan panggan panggan panggan panggan panggan panggan panggan panggan panggan Panggan panggan pangga					one	(515) 6	89-2761
Landowner	Jerry Hindman	COST CRESS OF PLYSTAGERS SERVICE STORMS OF THE SERVICE		germantsjonniskere klik nerenske er	na dalah dan kalendaran berapasah	er kill Medikannske en strekke kompaniste kompa	som somstan de	ion's duality, ambudays; traditions on a mbbil hig	The garage and a second large of the large o
Address	GIS 862203100002	anning talan (il) 1 habi giyo wal habiyi o da nahay indonyaha da baba	mysion van top et is a hydold	periodical control or the second of the seco	eredekkeninden skie	Ph	one	whice the consideration of processing the constraint of the constr	outpeak of the ballet about place control consequence
Request Taken By	Tina Schlemme	tor estation of the second	AND SEED OF SE		olech wester have seen	aden a programme de la program	nu t vinne 'T ner .	TOTAL TOTAL LEV WAY AND SHEET A	e de la companyo de l
Available for Repair	Now? ✓ Yes	,				Date Avai	lable	Magnifica model de la composito de composito de la composito de la composito de la composito de la composito de	nadd the desire to make the desire to the
Problem Description	Tile plugged in the RR ROW	about 450' south o	f 280th	Street.			эсэрхүсж мүнхэнжэгсэ		a construction to the state of
						And the state of t		and a company	1
·							zam (Mail s., aragyk)	ineme armitistra filologistra (m. 1944 - militare (m. 1944 - militare (m. 1944 - m. 1944 - m. 1944 - m. 1944 -	
						and another services (*)		and an and an and an and an an and an	-
						Conflictor and department		and the state of t	
Repair labor, materi	als and equipment		Markey for your history consider.	n gendu gerdu ak dinari i bilgar sa na 400 k	istrojeni ar a	Productive and the second		and the second s	and the state of t
eget even vedd tead an ei gene degeniaeget veder 50 fe en wedd tead en fe'i fe'r en eifet ea a fe'i Pennigen ei gene an gene an gene a fe'i gene fe'han begad e gaal d'hedd tead e ta get be a geld ea a en d'hedd	e the second section of the second section of the second section of the section of the section of the section of the second section of the second section of the section of		aya dheesa (falanyala ee ee a gaala (gaala (z ajrojago a njanongo kie	NO ACCEPT AND A PRINTED RESIDENCE OF ARTISTS LANDING L	E 00-E abiolicipar fonce, v.		
Potential Wetlands?	☐Yes-Repair existing tile	e only		No-Repa	ir an	d maintain	tile		
Repaired By:	,	Now, which is not a public and the price of the price of the price of the public and the public		ole who are a literature of that the of The reli	tomate and organization		ور د العداد العداد والعربية		rest of the last o
Date:									
Please send stateme	ent for services to:			ty Audito hlemme	r's O	ffice			
Phone (641)	939-8111	•		on Ave,	Suite	1			
Fax (641) 935			a, IA 50		_				
Nagles and analysis copy provided in the Proposition of Prop. Promoted Right of State Prop. vol. (1980) of Prop. Promoted Right of State Prop. vol. (1980) of Prop. vol. (1980) o	emunksy. Irok lakujonyn inn inklija. Irojak islovyn (hhi ak hall) biskhinder kkiisti kendenleidelit, danaliki	the Silver (the Emily) at the Chamber specific general that are reconstituted upon a bit and discussion with	make water through whater w	or Valence because the 11 heavy	pa 106 Pr 201 - P Parks 5 P	graph from magain magaine pagainte source à la conse de	igon outsupendient	For Office	ce Use Only
A management.						O subsection			



Auditor's Office Hardin County 0 0.0275 0.055

0.22 Miles

Date: 11/29/2017	Houck, Gary W. A. Rilla A. 112. Houck, Gary W. A. Rilla A. Family Trust - 12 Houck, Rilla A. 112. Houck, Gary W. B. Rilla A. Family Trust - 12 Houck, Rilla A. 1128723-34502018 13254 S. F. Hwy 175 10.00 Briess -8723-4502004 - 2016-2		420-6220320001 200-001	100.003.	COPA STANDARD STANDAR
Miles	Houck, C. Blerbaum, Elizaboth, N Trust Harte Farm Management, Inc. 187222 Bierbaum, Elizaboth H Trust 19822 Bierbaum, Bi	280th ST. (Chrich)	D.D. 10, 55: 35.77	420-862203100002 Mindman, Gerald D.& Arleen E. Family Trust - 1/2 Hindman, Arleen - 1/2 Mindman, Gerald D.& Arleen E. Family Trust - 1/2 Hindman, Arleen - 1/2 35 acces 305.W.Cedar PD Box 96	About Scrid D.S. Arisen E. Family Jouet and Hindman, Arisen - 172 Hindman, Serald D.S. Arisen E. Family Jouet and Hindman, Arisen - 172 Hindman, Serald D.S. Arisen E. Pamily Jouet - 172 Hindman, Arisen - 172 30c. W. Cardan P.O. Box: 98
	390-372234300004 Blerbaum, Elizabath H Trust Hertz Farm Mannagement, Inc. Blerbaum, Elizabeth H Trust 36 agrees 106 Suffolk Rd	A20-862203109005 Hindman Portel C Hindman Portel C Since Sacres 28243 K Ave	267 33.52. 420-822203100001 1404 Farms, Lid LaMar Farms, Lid LaMar Farms, Lid 14656 260th St.		420-862203100003 Lankar Farms, Ltd Lankar Farms, Ltd Salaries 14856-260th St
	No. 143	422-65225420002 D.S. H Family Partnership D.S. H Family Partnership S. Dennis K Friest 14283 CO Hwy D65	1265.88 EN'E.	8'S)	A 20-86204200003 Broadle, Robert K Broadle, Debra D 2 acres 3 acres 3 acres 3 acres 4 Demnis K Frest 1 acres 4 Demnis K Frest 1 acres 5 acres 4 Demnis K Frest 1 acres 5 acres 6 acr

The Data is provided "as is" without warranty or any representation of accuracy, timeliness or completeness. The burden for determining accuracy, completeness, imeliness for or the appropriateness for use rests solely on the requester. Hardin County makes no warranties, express or implied is to the use of the Data. There are no implied warranties of marranties of maintenance, correction and update. Cadastral Data represents land ownership, but does not define it. This Data does not replace a legal survey.

Drainage District:

55 - Division 3 - Lateral 12

Repair Summary:

- Landowner indicated Lateral 12 tile is plugged in railroad right of way at approximately 450' south of 280th Street in the NW¼ of Section 3, Township 86 North, Range 22 West.
- Excavated hole on east side of railroad tracks and found VCP lateral tile. Pushed tile locator upstream (to West) approximately 30-40 feet where it stopped next to a large mulberry tree in railroad right of way that has been cut down. Mulberry tree is next to railroad box culvert and tile locator appears to have been stopped by tree roots, which are plugging tile.
- Attempted to televise upstream, but only could get 7.5 feet due to sediment in deformed single wall HDPE tile.
- Excavated upstream on lateral tile on west of railroad and found water flow to be sluggish and poor.
- Section of VCP Lateral tile removed was replaced with temporary single wall HDPE patch.

Contractor Time and Materials (spent while CGA was on-site):

Due to scheduling conflict, CGA construction observation was not present while contractor was investigating.

Additional Actions Recommended:

- Remove trees within 50 feet of the existing lateral tile (including inside railroad right of way).
- Root clean and jet the existing Lateral tile.
- CCTV inspect the existing Lateral tile to verify its condition.

I would estimate that the total cost of construction would be approximately \$5,000 for tree removal, root cleaning/jetting and CCTV inspection. This cost does not include engineering fees, Railroad Permits and Railroad insurance. This is assuming that the railroad will allow the Drainage District to remove said trees and work in their right of way. This cost is low enough that neither a hearing nor an engineer's report would be required. However, the tile may need replaced after CCTV inspection, which would be well over \$50,000.


OR

Replace existing Lateral tile within the railroad right of way.


I would estimate that the total cost of construction would be well over \$50,000 for replacing tile. This cost is high enough that a hearing and engineer's report would be required.



CONSTRUCTION ENGINEERING OBSERVATION REPORT	ī	DATE:	12/26/11
		DAYS OF WEEK:	SMOWTES
PROJECT NUMBER:		SHEET NO.	OF
COUNTY, ROUTE, ROAD:	00 KZ	bitasi No.	· Or
LOCATION:			
TVERCONDETONT OUT WOODY, AND WASHINGTON	TIOUD TOD		
DESCRIPTION OF WORK AND MATERIAL NAME, ITEM NO. AND LOCATION		EACH OPERATION, INC	LUDING CONTRACTOR/SUB
ARRIVAD & IT X 1113, CAULD AND		,	Berne
As sono They don or up on Born Sion		,	
STUES WARR TRACES. IF THE IS 1816 I			
ROUTS BAD OR BROKEN THE FRAM BR !			
CLEANED AND JETRO. ALL TREES IN AM			
100 (100 (100 (100 (100 (100 (100 (100			1533377
-			
(4) HOLE 20°25	<u> </u>	- F	
Triess (C)	6	- 44	
CLOSE TO RK 965 - (9)	1	1. 1	*
	14/	· ·	
- 1 1 1 1 1 1 1 1 1 1 1 1 1 1 1 1 1 1 1	1		
— — — — — — — — — — — — — — — — — — —	144	- 8'PE NTAKE? To e	APTURE SOVEFACE WHITER
1	1 86 B	BY COLUERS	`,
	SECTIO	en of VCP has be	EN REPLACED W
			O FLOWS NORTH TO
11			LINTO MAN. EXCELEN
1 REY HINEMAN 515-1687-9987			MAIN THE MAIN
ARRY HINEMAN 515-689-2761			OF LATERAL . FLOW
	A		ICCISH SLOW, TILE
		all the same of th	LAM 30-40 FEET WHEN
			E HAS BEEN CUT DOL
			GING TILE @ BOX CULLY
Certify that the work described in this report was			
Observer's Signature:	-	Date Prepared:	126/10
Reviewed by:		Engineer	•
		armand.	Date Reviewed




8" RASTIC THE TO LAT 12, POSSIBLE INTAKE




LOOKING WEST & UPSTREAM ON LAT 12, NOTE WHITE FLAGS




LOOKING WEST ON LAT 12, NOTE FRESHLY CUT TREES




@ LOOKING NOWTH ON W. R/W RIGHT ROAD




BOX CULVERT OVER TOP OF LAT 12




NORTH LOOKING INSPRCTION HOLE



LOOKING EDST dOWN LAT 12



LOOKING EAST DOWN LAT 12



TREES 80'+ NORTH OF LAT 12.



Williams Excavation & **Directional Boring** 102 Industrial Dr. Ackley, IA

Phone: 641-485-3925

Main Inspections Small Photos

Mainline ID:

City:

Address:

Project name:

DD55 LAT 12

FARMER DUG HOLE ON

5/16/18 DD 55 LAT 12

EAST SIDE OF TRACKS

Operator:

Start date/time: 5/16/2018 11:49 AM Asset length:

Weather:

7.5 ft.

Clay

Dry

Paul

Upstream node:

Depth US:

Downstream node:

Depth DS:

Pipe shape:

Pipe material:

Pipe height:

Pipe width:

Circular

Comments:

Observations

Distance	Dir. Length	From/To	Code	Modifier/Severity	Rating	Comments
7.5 ft.	U	1	Lateral			LATS-LEFT AND
						RIGHT



7.5 ft.

Pipe Type

VCP TO PE



End CCTV pue to debis in Flow line.

Inspection's photos

Start date/time: 5/16/2018 11:49 AM
Project name: 5/16/18 DD 55 LAT 12
Operator: Paul
Address: FARMER DUG HOLE ON FAST SIDE OF
TPACKS
Upstream node:
Downstream node:
Direction: Against the flow

Surface condition: Farm field
Pipe height:
Pipe width:
Pipe shape: Circular
Pipe naterial: Clay
Weather: Dry







Drainage Work Order Request For Repair Hardin County

Date:	4/30/2018	The side of the si
Work Order #:	WO00000210	
Drainage District:	Drainage Districts \DD 119	
Sec-Twp-Rge:	26-89-19 Qtr Sec: N1/2	
Location/GIS:		
Requested By:	Hardin County Engineer	
Contact Phone:		
Contact Email:		
Landowner (if different):	County Highway	*****
Description:	County Highway S56 has dip in pavement with tile runs directly under the road and has possib	y collapsed.
Repair labor, material	s and equipment:	
Repaired By:		Date:
Please reference work	order # and send statement for services to:	Hardin County Auditor's Office Attn: Drainage Clerk 1215 Edgington Ave, Suite 1 Eldora, IA 50627 Phone (641) 939-8111 Fax (641) 939-8245
or Office Use Only		
Approved:		Date:

Drainage District:

119 Lat 1C and 1C1

Repair Summary:

- Per previous investigation summary, contractor excavated sinkhole in the west ditch of County Highway S56
 and found 5 inch VCP private/Secondary Roads tile flowing from west to east. Said tile had been broken by a
 telecommunication utility line running through/on top of said tile. Directed contractor to contact the
 Secondary Roads Department as how to repair the private/Secondary Roads tile.
- While 5 inch private tile was open, ran tile locator downstream in it and found that Lateral 1C1 tile appears to run from south to north near the middle of the south bound land of County Highway S56.
- Visual observation of the upstream area could not find any standing water along County Highway S56 or in the fields west of the same.

Contractor Time and Materials (spent while CGA was on-site):

See attached Tabulated Contractor Time and Materials Sheet.

<u>Additional Actions Recommended:</u>

Even though the Secondary Roads Department filled the void under County Highway S56 with flowable mortar, it does not appear that the drainage tile has been blocked in the area (based on visual observation). Only further Investigation by excavation could confirm this, though. Given the location of the Lateral 1C1 tile (under road surface of County Highway S56, this would require excavation of the road surface). Given the expense and difficult nature of this, we recommend monitoring the situation to see if any further depressions in the pavement develop or if reports of restricted drainage occur.

It should be noted that it is unknown if there are any additional voids under County Highway S56 due to soil erosion by the Lateral tile. If there are, it is possible that the road surface of County Highway S56 could collapse during the monitoring period.p



Tabulated Contractor Time and Materials

Date	Totals	6/4/2018
Workman (hrs)	2	2
Mini Excavator (hrs)	2	2



CONSTRUCTION ENGINEERING OBSERVATION REPORT	DATE:	6/4/18
	DAYS OF WEEK:	SMTWTFS
PROJECT NUMBER:	SHEET NO.	, OF
COUNTY, ROUTE, ROAD:		•
LOCATION: S56 5.0F Acrosy		
DESCRIPTION OF WORK AND MATERIAL USED NAME, ITEM NO. AND LOCATION		•
	PAUL WHURMS ON SITE	
	1 W. SIDE S56, NOF	
FOUND 5" CLAY TILE RUNNING WTO E. PER		
50' to more OF Q. S. BOWN LOWE OF		
HE SAID VOID THAT WAS FIVED WITH FLOWER	BLE MORTOR WAS SOUTH OF 1	HOTH AND 30" SOUTH
OF X CULYERT IN S56. FOURT DRIVE HOLKS	IN HMA. NO OTHER HOLES IN	DITCH TOUND.
9:30 LEFT JOB.	X + x	WILL COME BACK +
	350-8"	SHOOT WITH GRE
1 man, mine Ex., 2 HRS.	350	
5- CLAY 0	<u>/ / </u>	
(3)	↑	
		•
I THINK THE VOID THAT THE COUNTY		
LAT IC. THERE IS A VERY VISIBLE CRACK AND		•
LOW SWALE IN 6 5. BOUND WAVE SEG.	\$ /40TH (MA	WKL.
AT THE END OF LAT IC (1000 FROM CMD N.OF 140M)		
There is a second of the secon	u cmp 1	
DF S56 IN Fram Fireps. However No		•
WATER BACKUPS CAN' BE SEEN @ SUFFREE. 15 1: 40	VOID AREA UNDER 556	7 yps. Come. To Fire
LUCKIN ALL SURFACE WATER RUNS N. TO 190TH THEN		
TO NE QUAD OF 140TH AND STO, down LAT I MAIN THE &		
AND SWALE, EVEN IF LAT IC 15NOT 100% IT WILL	•	
PROBBBLY DEANN SURFACE SURVES + DITCH LINE !	<u> </u>	· · · · · · · · · · · · · · · · · · ·
No ACTION NEEDED AT THIS TIME.		
	GPS*19 END LATIC	
I Certify that the work described in this report was incor	f	erwise noted.
Observer's Signature:		14/18

Engineer

Date Reviewed

Users\Ryken Standard Forms and Procedures\Company Forms\Construction Engineering Observation Report (1)

Reviewed by:











```
6928 DD119 6-5-18RB

1,3645586.488,5043591.749,1108.983,140TH/S56

2,3645618.310,5043555.653,1105.113,HICK INTK

3,3645819.724,5043552.858,1100.561,FL BEEHIVE INTK

4,3645825.688,5043550.435,1103.073,GS 5"CLAY E/W

5,3645830.751,5043550.385,1102.991,UGTL

6,3645817.161,5043550.885,1103.001,UGTL

7,3645915.720,5043554.522,1103.235,FL 24"CMP

8,3645826.996,5043577.882,1107.744,EOA S56

9,3645827.607,5043600.315,1107.707,EOA S56

10,3645826.640,5043582.140,1107.916,TILELOCATE LAT1C

11,3645533.241,5043562.363,1103.961,FL 24"CMP

12,3645502.642,5043581.919,1108.692,EOA S56

13,3645501.993,5043604.186,1108.826,EOA S56

14,3645501.978,5043597.982,1109.080,BOREHOLE CONC

15,3645502.227,5043586.244,1108.916,BOREHOLE CONC

16,3645014.313,5043586.757,1111.447,EOA S56

17,3645015.371,5043608.858,1111.585,EOA S56

18,3645014.024,5043590.506,1111.716,HMA LOW SPOT N/S

19,3644916.409,5043600.460,1113.120,HMA ENDLAT1C

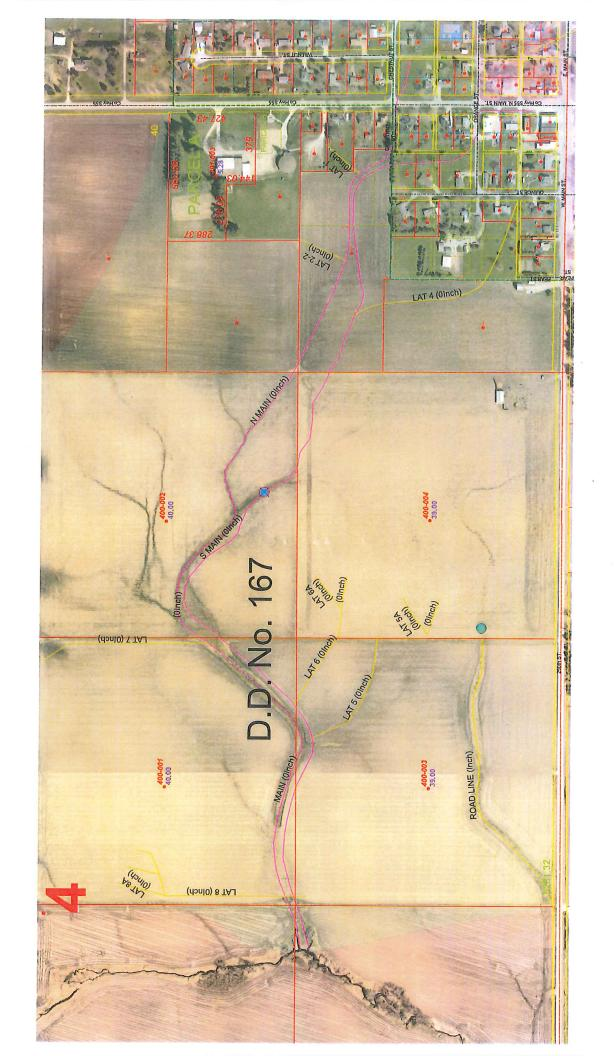
20,3666252.640,5048812.103,1068.407,GPS 7001

7002,3650755.010,5048875.510,1090.740,Autonomous Setup
```



Drainage Work Order Request For Repair Hardin County

Date:	4/26/2018		
Work Order #:	WO0000208		
Drainage District:	Drainage Districts \DD 167		
Sec-Twp-Rge:	04-86-20 Qtr Sec: NE SE		
Location/GIS:	86-20-04-400-002		
Requested By:	Robert Jenson		
Contact Phone:	(641) 849-0341		
Contact Email:			
Landowner (if different):	Neil Martin		
Description:	Blowout in lower end of waterway in NE SE 4-8		
	ground cover over the tile in this area is very sh	allow.	
Repair labor, material	s and equipment:		
Repaired By:		Date:	
Please reference work	order # and send statement for services to:	Hardin County Auditor's Office	
		Attn: Drainage Clerk	
		1215 Edgington Ave, Suite 1 Eldora, IA 50627	
		Phone (641) 939-8111	
		Fax (641) 939-8245	
For Office Use Only			
Approved:		Date:	



Drainage District:

167

Investigation Summary:

Landowner in the NE% SE% of Section 4 Township 86 North, Range 20 West reported a blowout/sinkhole in waterway, with smaller depressions upstream (northwest) of said larger blowout/sinkhole. Visual observation found a 6 inch VCP tile $1\%'\pm$ to $2'\pm$ deep (assumed to be south main tile). Water is exiting the tile through multiple holes upstream, flowing overland flow to the southeast through the waterway, and then entering back into the tile.

<u>Contractor Time and Materials (spent while Ryken was on-site):</u>

None as only visual observation performed.

Additional Actions Recommended:

Given the nature of the water flow, it is evident that a tile blockage exists within the area of investigation. Said blockage should be found, removed, and then both the blowout/sinkhole repaired. Also, the multiple holes upstream should be excavated and repaired as necessary. Due to the lack of soil cover, repairs would typically be performed with concrete pipe. However, concrete pipe is only available in 12 inch and larger diameter. Therefore, the repairs must either be performed with 6 inch dual wall HPDE tile or 12 inch concrete pipe.

Since this is the second work order in 2 years in this area, the District Trustees may wish investigate relocation or replacement of the district tile to provide for more soil cover, extended lifespan, and fewer repairsp.



CONSTRUCTION ENGINEERING	DATE:	5/11/18
OBSERVATION REPORT	DAYS OF WEEK:	SMTWTFS
PROJECT NUMBER:	- SHEET NO.	
COUNTY, ROUTE, ROAD:	Silvid Ivo.	OF
LOCATION: NEW PROGINERS, WEST		
DESCRIPTION OF WORK AND MATERIAL USED FOR NAME, ITEM NO. AND LOCATION		LUDING CONTRACTOR/SU
ARRIVAD @ Jon SIR 9:00 A.M., CAU		
the MET ME AND SPENE HIS BOKYD OUT		
1/2 - 2' drep, BLOWING ONT WATER IN MU		
Ble Jaints . Must Hongs A Country & dawn &		
BUT JONES AND THEN GO BACK INTO TI		
THIS LOVES TO BE THE S. MAIN	· ·	
FUR AND EX BLUDIAGE ASAP.	THE REST OF TIME SHOWS	BE OK.
TAIKED TO ROBERT ABOUT SHIFTING SWAVE O		
THIS wire BR A ON GOING DROBATION WITH	TAK MINI OVER COLRE	THIS BUT JOINT TICK
Has.		
<u>, </u>		
GOING BACK LINTO 7	1	
	y on	•
FLAC WATE	& FLOWING OUT OF MUSTIPLE	Horas
	P Fac	
\ \ \ \ \ \ \ \ \ \ \ \ \ \ \ \ \ \ \	DILAC	4
	A Daniel	-
	P	NEW
•	,	PROVIDE
	·	
	·	
I Certify that the work described in this report was incorpora		therwise noted.
Observer's Signature:	Date Prepared:	5/11/18
Reviewed by:	Engineer	
		Date Reviewed .

